



Uqwt eg<'÷

Asia

Occurrence

Asia: 3,949

World: 10,319

38%

Damage

Asia: 1,226,204 millions US\$

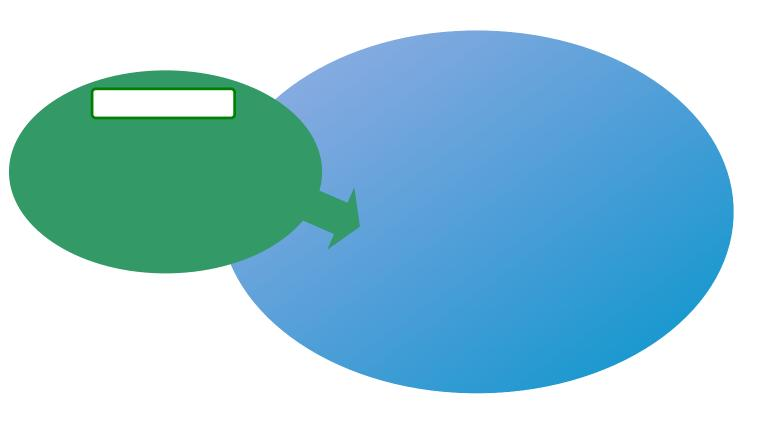
World :2,562,390 millions US\$

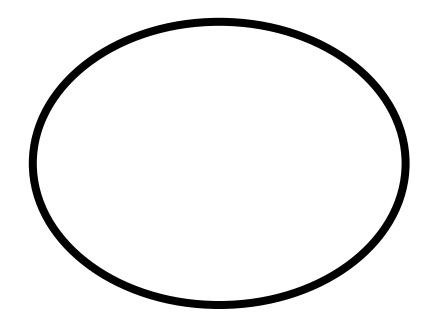
60%

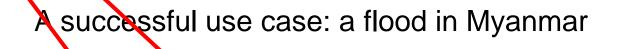
Affected

Asia: 5,294,962,652

90%







Myanmar Information

villages with the support from

The picture illustrates the extent of the floodwaters

Lì^} cāj^|ÁSE ãocq Á[*[Á&æ; Áà^Á seen!

A successful use case: a flood in Myanmar

Courtesy: RRD

Challes and efforts toward the improvement

Timeline

Flood in Viet Nam Quang Binh Province on 14 October 2016

72-hour (12 to 14 Oct.) accumulated rainfall according to GSMaP



More user-friendly information:

~Estimation of the number of affected people by using inundation map created by ALOS-2 in combination with the information on population distribution~

Thank you!

Çox • æ ol!